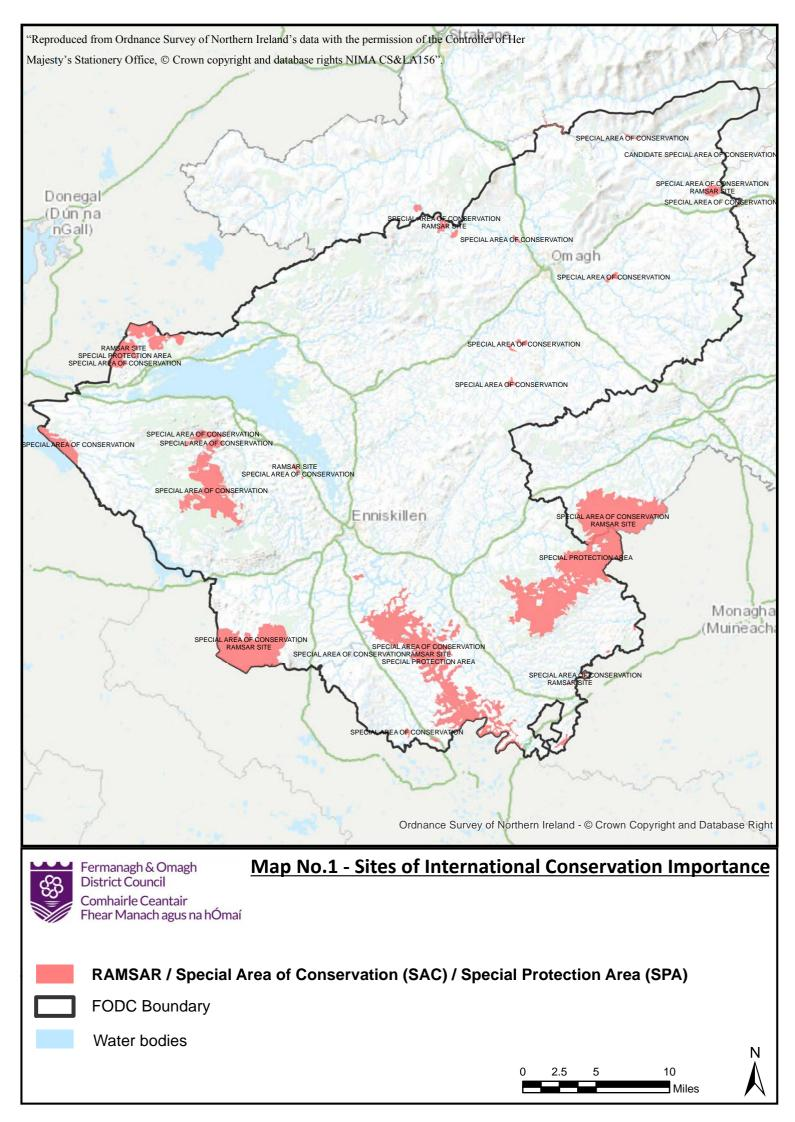
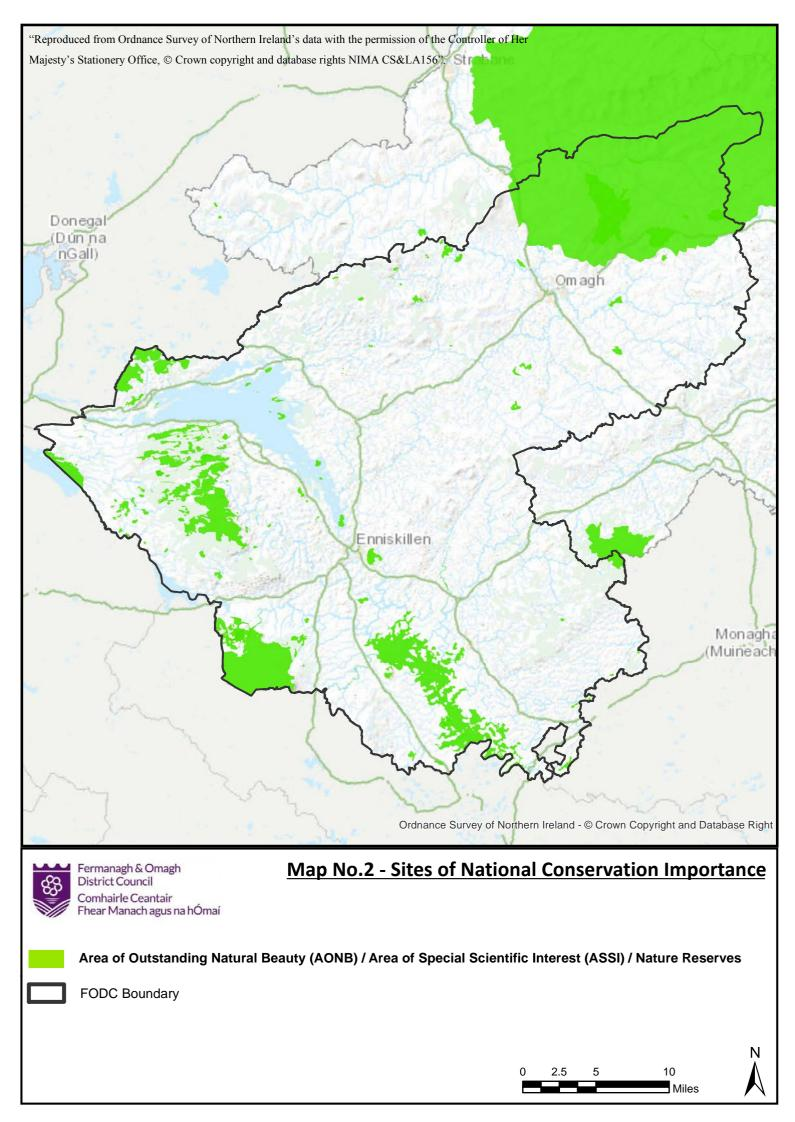
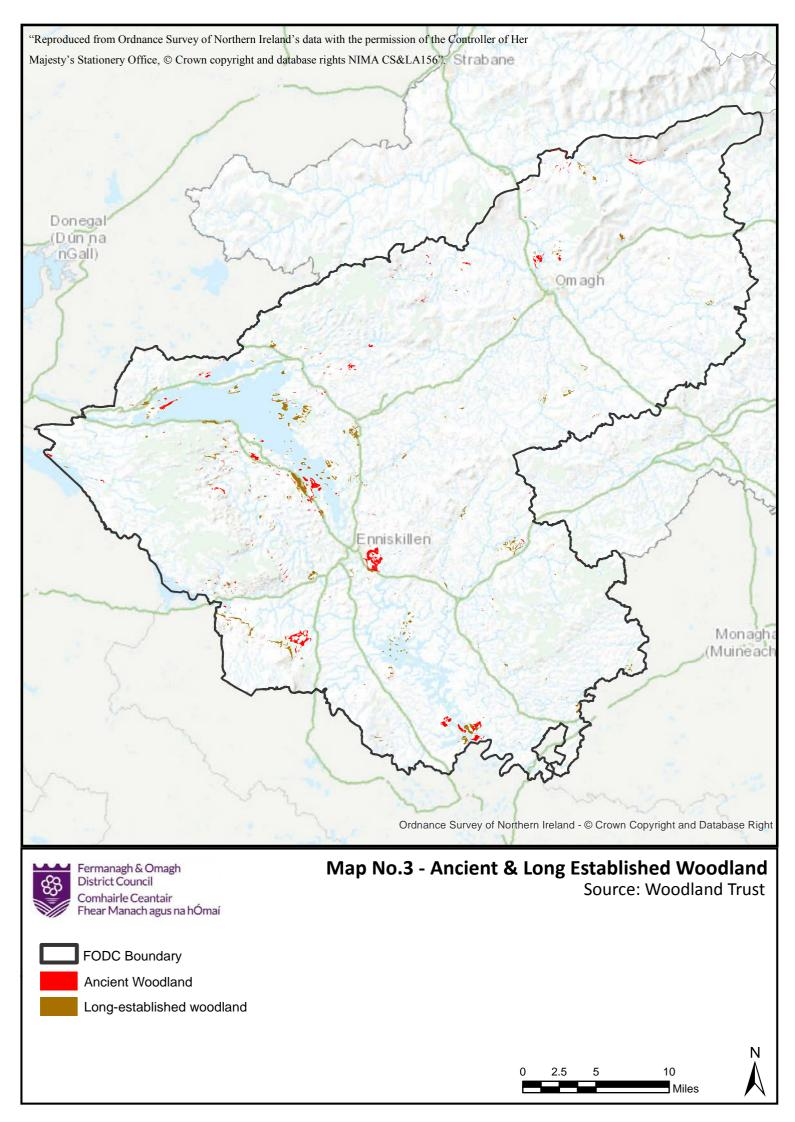
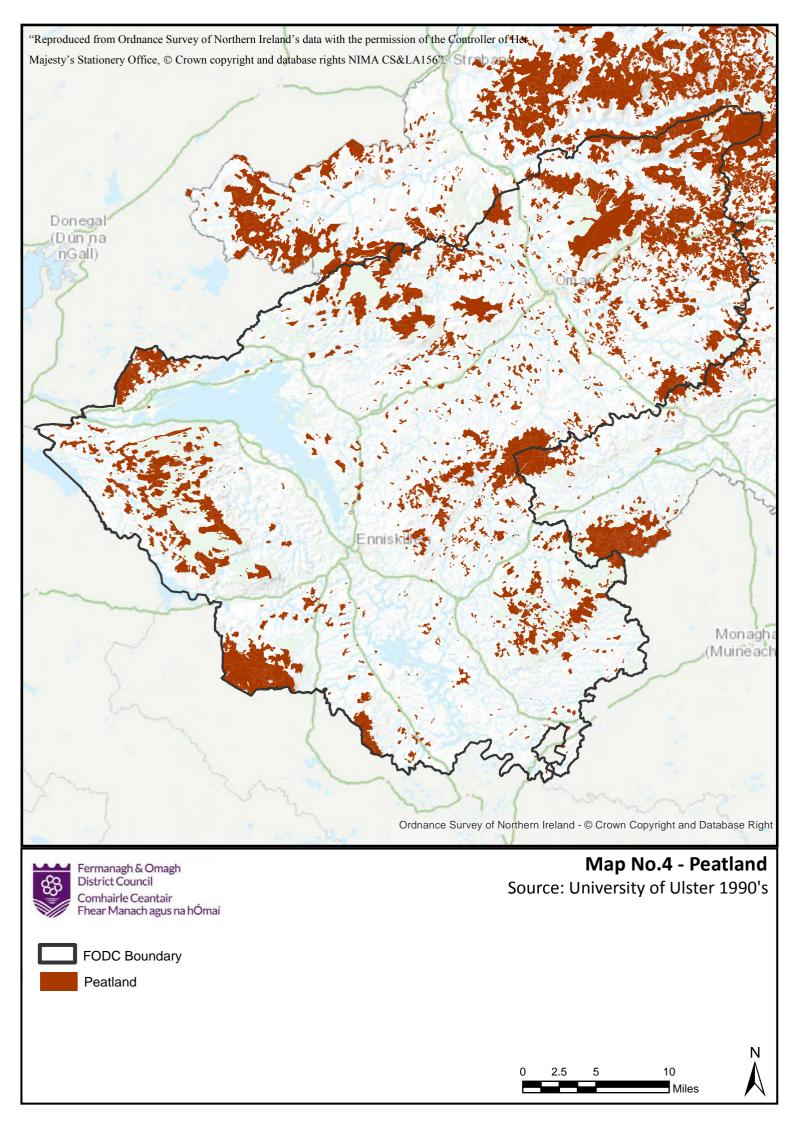
Appendix 6 Maps

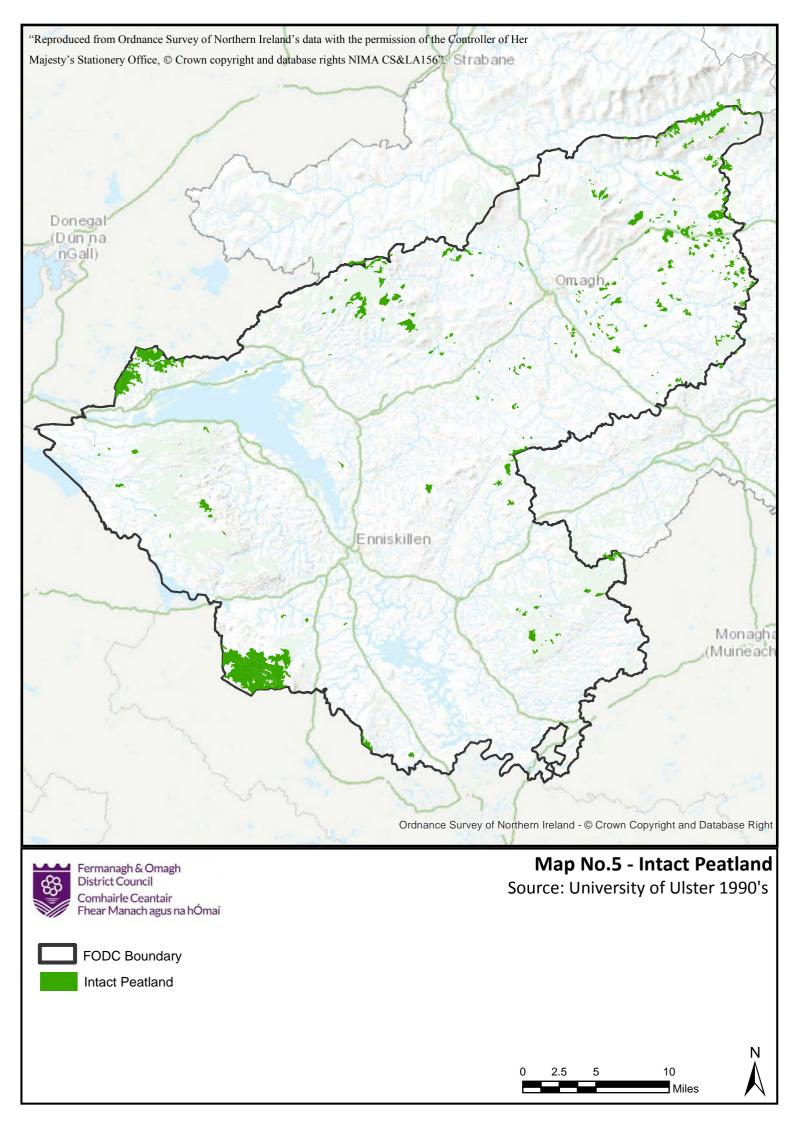
- Map 1- Sites of International Conservation Importance
- Map 2- Sites of National Conservation Importance
- Map 3- Ancient and Long Established Woodland
- Map 4- Peatland
- Map 5- Intact Peatland
- Map 6- Listed Buildings
- Map 7- Sites and Monuments Records
- Map 8- Flood Risk
- Map 9- Landscape Character Areas
- Map 10- Multiple Deprivation Measure 2010
- Map 11- Scheduled Monument Areas
- Map 12- Water Framework Directive

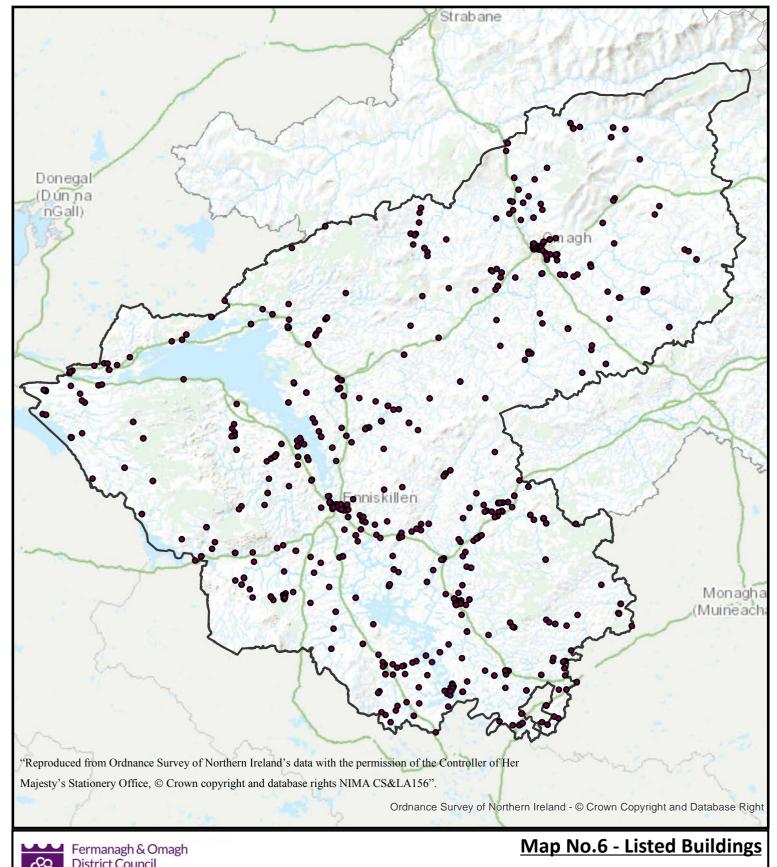














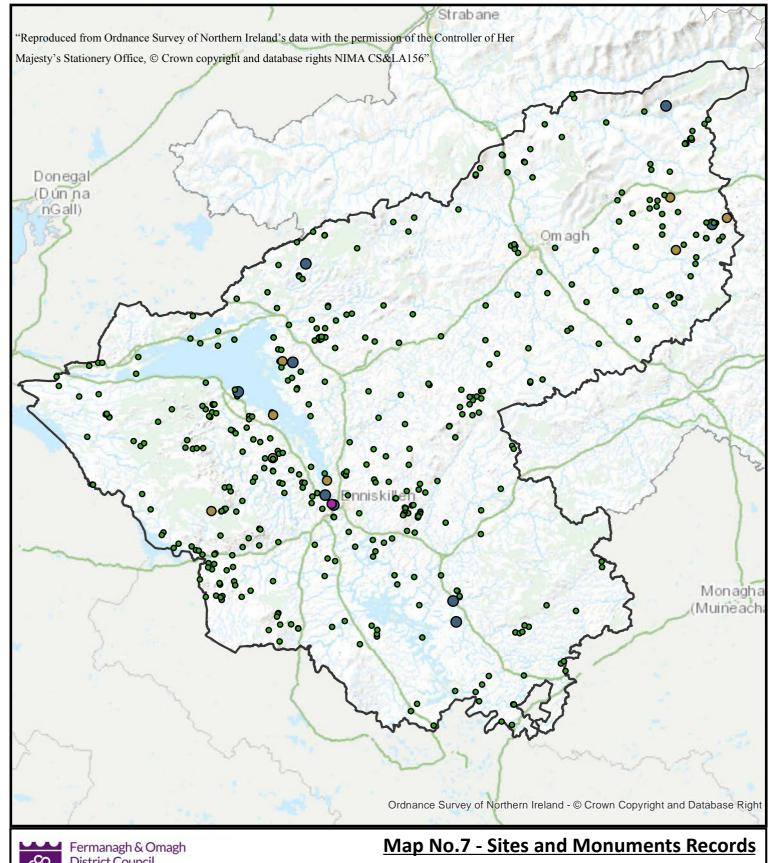
Source NIEA



Listed Buildings









Source NIEA



FODC Boundary

Protection

- Listed
- Scheduled
- State Care
- State Care and Scheduled





